

2 February 2024

Dear

Ref: OIA-2023/24-0368

Official Information Act request relating to correspondence between NIWA and NEMA between 13 July and 17 July 2021.

Thank you for your Official Information Act 1982 (the Act) request received on 18 December 2023. You requested:

"I am seeking the correspondence between NIWA, and also NEMA, to either the Buller District Council or West Coast Regional Council in the days prior to the July 2021, Buller River flood.

This is to cover the period from Tuesday 13th July 2021 through to midday on the Saturday, 17th July.

As I am interested in weather and other warnings or advisories given, this may also include correspondence to affiliated agencies, Civil Defence, Emergency Management agencies."

I note that you have also submitted a request to the National Institute of Water & Atmospheric Research Ltd (NIWA). Staff has contacted NIWA, and I am advised that NIWA will be responding to you directly in regard to matters that relate to their request, and I refer you to their response.

I have identified some correspondence of a general nature between the National Emergency Management Agency (NEMA) and either the Buller District Council or West Coast Regional Council in the period from Tuesday 13 July 2021 through to midday Saturday 17 July 2021. Also, there are some emails and material of a general nature that provide updates – please see the attached bundle for this information.

I have decided to release the relevant parts of the attached bundle of documents ("the bundle"), subject to some information being withheld. Unless expressly noted in the bundle, the information that is withheld is done pursuant to s9(2)(a) of the Act, to protect the privacy of natural persons.

Also, please note that information which is considered "trivial" (such as embedded branding images) has not been included in the information to be released and is withheld pursuant to s18(h) of the Act.

In making my decision, I have considered the public interest considerations in section 9(1) of the Act. No public interest has been identified that would be sufficient to override the reasons for withholding that information.

You have the right to ask the Ombudsman to investigate and review my decision under section 28(3) of the Act.

It is proposed that this response will be published on the Department of the Prime Minister and Cabinet's website during our regular publication cycle. Typically, information is released monthly, or as otherwise determined. Your personal information including name and contact details will be removed for publication.

Yours sincerely



Anthony Richards Chief Advisor to the Deputy Chief Executive, Emergency Management

From:	<u>^EXT: Jo Paterson</u>
To:	Dave Kenny; David Horne
Cc:	Brendon Russ; Ajay Makhija [NEMA]
Subject:	FW: West Coast CDEM - Severe Weather: Metservice Heavy Rain Warning: MONITORING STATUS
Date:	Thursday, 15 July 2021 12:22:19 pm
Attachments:	image001.png
	image002.png
	Not relevant to your request
Importance:	High

Hello Dave and David.

Please see the below from me. Also please note I have heard indirectly that you have impacts to your network in the Reefton area:

There is a large Spark outage today for most of the south island using 03 numbers on a landline. This has affected the Reefton Service Centre phones, but not internet/email etc. so you can still contact them via email.' - BDC IT Team

From now on until this event is over please make sure to contact myself or the following contacts of any impacts to your network and estimated restoration times. As you are aware telcos are critical to monitoring risk and impact during response and West Coast CDEM and agencies are currently monitoring and looking to potential escalate and therefore are reliant on understanding impacts to Lifelines especially Telcos. Please call or email any time.

Nga mihi

Jo Paterson

Natural Hazards Analyst & Lifelines Manager

Mobile:

Email: jo.paterson@wcrc.govt.nz

Web: www.westcoastemergency.govt.nz

From: Jo Paterson Sent: Thursday, 15 July 2021 12:13 PM Cc: Brendon Russ <brendonr@wcrc.govt.nz> Subject: West Coast CDEM - Severe Weather: Metservice Heavy Rain Warning: MONITORING STATUS Importance: High IN CONFIDENCE, NOT FOR DISTRIBUTION Morena, West Coast CDEM - Severe Weather: Metservice Heavy Rain Warning As you are aware there is a warning in place for our region. Of concern are the large totals and peak intensities about the ranges and on the coast for Buller, Grey and Westland districts.

West Coast CDEM Group will be monitoring the forecasts leading into this event. If you are concerned about any issues or risk to your assets and potential impact to our community. This will enable analysis for contingency planning and decision making as the event progresses by our partner agencies

0

We will be in contact with critical lifelines if we require more information Kind regards.

Jo Paterson

COMMUNICATION:

Please contact myself or Brendon with regard to this event. If we are unreachable, please contact the CDEM Duty Officer. Please note this will change if we were to activate an EOC and/or ECC. 0

All Lifelines key contacts are in the attached document

1. Jo Paterson – Lifelines Manager & Lifelines Utility Coordinator

io.paterson@wcrc

Itility Coordinator 2. Brendon Russ – backup Lifelines

3. CDEM Duty Office s9(2)(g)(ii

brendonr@w

INTELLIGENCE:

WEATHER FORECAST INFORMATION:

Please see further details at: https://www.metservice.com/warnings/home Warnings: https://www.metservice.com/warnings/home Watch: https://www.metservice.com/warnings/severe-weather-outlook Thunderstorm: https://www.metservice.com/warnings/thunderstorm-outlook Coastal: https://www.metservice.com/warnings/marine & https://www.metservice.com/marine _____ HEAVY RAIN WARNING - ORANGE _____

Heavy rain may cause streams and rivers to rise rapidly. Surface flooding and slips are also possible and driving conditions may be hazardous.

Area: Nelson west of Motueka

Valid: 31 hours from 6:00 am Friday to 1:00 pm Saturday

Forecast: Expect 230 to 280mm of rain about the ranges with 130 to 180mm about the coast. Peak rates of 15 to 25mm/h expected from Friday afternoon.

Change note: Upgraded to Orange Warning

Area: Buller

Valid: 41 hours from 1:00 pm Thursday to 6:00 am Saturday

Forecast: Expect 330 to 380mm of rain about the ranges, and 150 to 200mm about the coast. Peak rates of 20 to 30mm per hour expected

from Friday afternoon.Thunderstorms possible. Area: Western ranges of Marlborough including the Richmond and Bryant ranges Valid: 18 hours from 4:00 pm Friday to 10:00 am Saturday Forecast: Expect 120 to 180mm of rain. Peak rates of 15 to 25mm/h expected. Change note: Upgraded to an Orange Warning Area: The headwaters of the Canterbury lakes and rivers from the Rakaia river northwards Valid: 29 hours from 11:00 pm Thursday to 4:00 am Saturday Forecast: Expect 300 to 350mm of rain about the divide, with 200 to 250mm within 20km east of the divide. Peak rates of 20 to 30mm/h expected from Friday afternoon to Saturday morning about the divide. Area: Westland north of Fox Glacier Valid: 36 hours from 6:00 pm Thursday to 6:00 am Saturday Forecast: Expect 330 to 380mm of rain about the ranges, and 150 to 200mm about the coast. Peak rates of 20 to 30mm per hour expected from Friday afternoon. Thunderstorms possible. Area: The headwaters of the Canterbury lakes and rivers between Mount Cook and the Rakaia river Valid: 21 hours from 4:00 am Friday to 1:00 am Saturday Forecast: Expect 200 to 250mm of rain about the divide, with 150 to 200mm within 20km east of the divide. Peak rates of 15 to 25mm/h expected from Friday afternoon to Saturday morning about the divide. Area: Westland south of Fox Glacier Valid: 24 hours from 9:00 pm Thursday to 9:00 pm Friday Forecast: Expect to 100 to 150mm of rain. Peak rates of 15 to 25mm/h expected during Friday with thunderstorms possible. _____ STRONG WIND WARNING - ORANGE Strong wind gusts could damage trees, powerlines and unsecured structures.Driving may be hazardous, especially for high-sided vehicles and motorcycles. Area: Taranaki Valid: 19 hours from 8:00 pm Friday to 3:00 pm Saturday Forecast: Northerly severe gales gusting 120 km/h in exposed places. Change note: Upgraded to an orange warning Area: Marlborough Valid: 19 hours from 1:00 pm Friday to 8:00 am Saturday Forecast: North to northwest severe gales gusting 120 km/h in exposed places. Change note: Upgraded to an Orange Warning _____ Change note: Upgraded to an Orange Warning Area: Wellington, and Wairarapa south of Featherston Valid: 20 hours from 3:00 pm Friday to 11:00 am Saturday Forecast: North to northwest severe gales gusting 140 km/h in exposed places, but 120 km/h in exposed parts of southern Wairarapa. Change note: Upgraded to an Orange Warning An update for severe weather will be issued by: 9:00 pm T 15-Jul-2021 **REALTIME WIND INFORMATION:** We have access to the FENZ weather stations across our region. To access these go to our public information map and click on the weather icons: We have access to the FENZ weather stations across our region. To access these go to our public information map an https://westcoastcdem.maps.arcgis.com/apps/webapatewer/index.html?id=b5a7e658519f4afa9ae7d1ef2de8a2ea

PUBLIC INFORMATION:

To keep updated with the latest public information from us please use the link to view our <u>Official Public Information & Emergency Situation Map</u>. And follow our Facebook page or Website for further information:

https://www.facebook.com/emergencywestcoast/

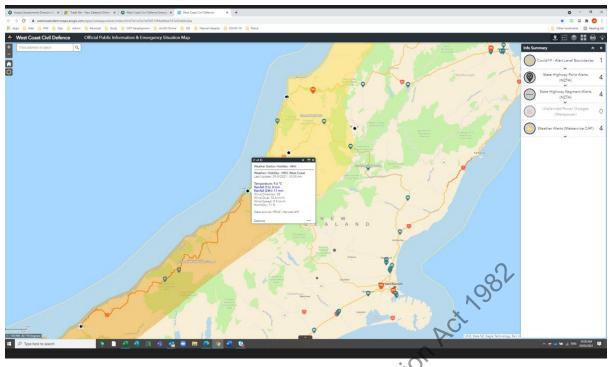
https://westcoastemergency.govt.nz/

Kind regards, Jo Paterson

Natural Hazards Analyst & Group Lifelines Manager Cell:



Released under the Official Information Act 1982



Released under the Official Information

 From:
 ^EXT: Jo Paterson

 Subject:
 Fwd: Landline phones are working again

 Date:
 Thursday, 15 July 2021 1:32:15 pm

 Attachments:
 image001.jpg image002.png image003.jpg

Fyi

Get Outlook for Android From: Erica Andrews <erica.andrews@wcrc.govt.nz> Sent: Thursday, July 15, 2021 1:17:16 PM To: Jo Paterson < jo.paterson@wcrc.govt.nz>; Brendon Russ <brendonr@wcrc.govt.nz> Information Act 1982 Subject: FW: Landline phones are working again fyi **Erica Andrews Emergency Management Officer - Buller District** Group Public Information Manager Tel. 03 744 7338 M: E: erica.andrews@wcrc.govt.nz Website: www.westcoastemergency.govt.nz ? From: Hayden Sharpe <Hayden.Sharpe@bdc.govt.nz Sent: Thursday, 15 July 2021 1:10 PM To: BDC All Staff (Council-wide) <All_Staff@bdc.govt.nz> Subject: Landline phones are working again This email is from an external sender. Please be careful with any links or attachments. Hi Everyone, All landline phones are working, and the Reefton SC is contactable via phone again Thanks Hayden Hayden Sharpe Leader | Email Hayden.Sharpe@bdc.govt.nz Buller District Council | Phone 0800 807 239 | www.bullerdc.govt.nz

PO Box 21 | Westport 7866

Community Driven | One Team | Future Focused | Integrity | We Care

Email Disclaimer: This correspondence is for the named person's use only. It may contain confidential or legally privileged information or both. No confidentiality or privilege is waived or lost by any mistransmission. If you receive this correspondence in error, please immediately delete it from your system and notify the sender. You must not disclose, copy or relay any part of this correspondence if you are not the intended recipient. Any views expressed in this message are those of the individual sender, except where the sender expressly, and with authority, states them to be the views of Buller District Council.

Buller District Council Website	

This email has been filtered by SMX. For more information visit smxemail.com

Released under the Official Information Act, 1982

From:	NEMA National Warning System
To:	Kevin Fenaughty [NEMA]
Subject:	NEMA National Coordination Centre activated
Date:	Friday, 16 July 2021 12:21:53 pm
Attachments:	South Island Severe Weather Initial Action Plan July 2021.pdf

The National Emergency Management Agency National Coordination Centre (NCC) has been activated at Mode 2 in support of the response to the South Island Severe Weather.

Please find attached an initial National Action Plan.

?

No actions required from NCC liaison agencies at this time:

Other agencies are NOT required to report to the NCC facility at this time but your own internal procedures may apply. Representatives from liaison agencies will be contacted directly if the situation escalates and we require further support.

<!--[if !supportAnnotations]----<!--[endif]-->

Severe Weather Initial Action Plan



National Emergency Management Agency Te Rākau Whakamarumaru



New Zealand Government

Te Kāwanatanga o Aotearoa

NEMA National Coordination Centre Initial Response Plan	
Incident: Severe Weather	Action Plan No: 1
NCMC Mode: 2	Date/time of issue: 16/07/21 11:30 hrs
Operational Period: 16/07/21 09:00 hrs until terminated by National Controller	Incident Classification:
Contact: phone: s9(2)(g)(ii) email: s9(2)(g)(ii)	[Insert classification number] N1 = A minor national level response N2 = A moderate national level response N3 = A major national level response N4 = A severe national level response

Summary of incident

C

MetService have issued a Red Warning for Heavy Rain for Buller and Westland north of Fox Glacier regions. This rain is expected to cause dangerous river conditions and significant flooding. Slips and floodwaters are likely to disrupt travel, making some roads impassable and possibly isolating communities.

5

(Red warnings are reserved for only the most extreme weather events, where significant impact and disruption is expected. It signifies that people need to act now as immediate action is required to protect people, animals and property from the impact of the weather).

Up to 120mm has been recorded in some areas, a further 200 to 280mm of rain is expected, and 90 to 150mm about the coast. Peak rates of 20 to 30mm per hour about the ranges, and thunderstorms possible.

There are also severe weather warnings in place for heavy rain in Westland (south of Fox Glacier), Nelson, Marlborough and the Canterbury headwaters, as well as strong wind warnings for Taranaki, Marlborough, Wellington, and the Wairarapa.

Key impacts could include isolation of communities, damage to property, roads and utilities along the West Coast of the South Island, as well as possible building and infrastructure damage.

This event is expected to intensify and may result in difficulties moving people and resources into affected areas.

Response activities

The National Emergency Management Agency (NEMA) has activated its National Coordination Centre (NCC) at Mode 2.

The West Coast CDEM Group has activated their ECC. Nelson-Tasman and Canterbury CDEM Groups are monitoring the situation.

Mission

To support activated CDEM Groups and coordinate resource requests in preparation for the impacts of what is likely to be a significant event.

Intent of the Initial National Action Plan

Government intent

The New Zealand public have confidence in the response. The Government is responsive to immediate and longer term needs of communities.

Purpose

The Initial National Action Plan covers the first 24-48 hours of the response. Depending on the nature of this response a further NCC action plan may be developed based on the specifics of this event

This Initial National Action Plan aims to coordinate response-critical information requirements, pre-identified requests for assistance and response priorities.

Through this Plan, we will anticipate arising issues and facilitate proactive and effective response coordination with CDEM Groups and central government agencies (where required) to assess needs and impacts, establish mechanisms to deliver essential services to affected communities, and ensure public safety and wellbeing.

Response objectives

Understand the situation and impacts

Preserve life, protect health, limit the spread of disease and provide health and welfare services to affected communities

Prevent casualties from related hazards

Ensure the provision of essential services

Provide critical resources

Enable movement of people and freight into and out of the affected areas

Communicate with affected communities and the wider public throughout the response.

Mobilise the response structure at all levels

Preserve governance

Maintain law and order

Prepare for recovery

Priorities for this operational period:	To achieve the above priorities we will:	Responsible:
Establish response structure	Activate and staff functions as appropriate Communicate the structure with Director / Minister / CDEM Group(s) Establish and communicate a reporting	Control Team Operations
	regime Determine & communicate teleconference regime	Operations Control Team
	Establish National Recovery arrangements	Control Team
Establish impact	Ascertain information from Groups according to: • Evacuation statuses • Lifelines • Access	dntelligence
Confirm CDEM Group responses are in place	Establish CDEM Groups' response statuses Obtain CDEM Group action plans	Intelligence
	×O ⁽¹⁾	Operations
Establish national coordination	Establish IMT meeting regime Coordinate national level information Coordinate national level response activities	Intelligence Intelligence Control Team; Logistics
Informing the Minister	Provide an initial briefing to Minister Establish a schedule for Minister's updates	Policy Control Team
Ensure adequate staffing of all functions.	Establish a staffing roster	Logistics (Facilities)

Designated Tasks

The following designated tasks are listed by agency and are in addition to BAU and tasks listed in the CDEM Plan 2015.

National Controller (NCC)

C

Workstream	Critical tasks
Command, control and communication	 Activate the NCC. Establish contact with CDEM Groups, other National Coordination Centres (NCCs), sector coordinating entities, and science and research organisations, where applicable. Identify supplementary staffing requirements and communicate these to agencies.

Workstream	Critical tasks
	 Consolidate personnel, equipment and supply requests from CDEM Groups and other agencies.
Reconnaissance and information collection	 Consolidate and communicate reconnaissance and information collection outputs.
	 Coordinate reconnaissance to ensure the best use of assets, including providing access to reconnaissance flights for road and rail engineers.
Health	 Support the provision of public health response and disease surveillance and monitoring in affected areas, in conjunction with the Ministry of Health.
	• Via the National Welfare Manager, consider activation of the NWCG.
	Establish contact with CDEM Group Welfare Managers and determine the need for NWCG support.
Welfare	 Activate all welfare services sub-functions as per agency responsibilities in the National CDEM Plan 2015, if required.
	 Establish contact with support agencies, and ensure national and regional sub-function coordination, if required.
Lifeline utilities restoration	 Work with SCEs to prioritise restoration, including providing details of priority locations for restoration, if required.
Public information management	 Coordinate shared media engagement for CDEM Groups as appropriate to ensure that the public sees a 'joined-up' approach to the overall response.
Affected CDEM Groups	

Affected CDEM Groups

Workstream	Critical tasks
Command, control and communication	 Activate ECCs as per own plans and procedures, without waiting for direction. Establish contact with the NCC.
Reconnaissance and information collection	 Source and communicate to the NCC the critical information requirements. Advise the NCC of support requirements to maintain or enable response.
Public Information Management	 Initiate the dissemination of public safety messages within their remit and/or for which they are the 'authoritative voice' using available communication channels. Initiate the dissemination of response specific information within their remit and/or for which they are the 'authoritative voice' using available communication channels.

Limiting factors

- 1. Incomplete information on impacts, resources and needs.
- 2. Shortage of trained staff in all response agencies.
- 3. Recovery structure not in place, to allow joint-planning for transition to recovery.
- 4. Availability of lifeline utilities in the affected areas.

Resource needs

All requests for national support are to be directed to the NEMA NCC.

Note that additional resources may be controlled by CDEM Groups.

Information flow

As per the National CDEM Plan 2015 and CIMS.

Emergency Operations Centres (EOCs) are to provide information to Emergency Coordination Centres (ECCs).

ECCs will provide a collated return to the NCC.

Public information plan

Domestic

NCC and affected CDEM Group Public Information Managers are to engage with national and local media across all mediums (including social media) to;

- 1. Provide advice to the affected population on what to do and how to access support.
- 2. Reassure the affected population through the provision of updates on the response, and how people can support the response.

See "Consistent messages for CDEM" at <u>http://www.civildefence.govt.nz/cdem-</u> sector/consistent-messages for-cdem/

National level Spokespeople

- Minister of Civi@Defence
- Director CDEM

Communications

Email, landline and mobile phone remain the primary means of communication.

NCMC phone:	s9(2)(g)(ii)
NCMC email:	s9(2)(g)(ii)
NEMA webpage:	http://www.civildefence.govt.nz/

Organisation

National response structure as per the National CDEM Plan 2015 and CIMS.

Lead Agency	1	
National:	NEMA (through NCC)
Regional:	CDEM Groups	
Appointments		
Director CDEM:		Gary Knowles
National Controller:		Roger Ball

Approval and distribution		
Action Plan prepared by:	NCC Planning Function	
Action Plan approved by:	Jo Guard Response Manager	
Released	NCC Planning Function Jo Guard Response Manager Age Anager Age Age Anager Age Age Age Age Age Age Age Age Age Age	

From:	Susan Shaw
To:	<u>^EXT: Jo Paterson; rb@wcrc.govt.nz; alexc@wcrc.govt.nz</u>
Cc:	s9(2)(g)(ii) Graeme Blick
Subject:	West Coast - Severe weather warning - Potential imagery sources - 16 July 2021
Date:	Friday, 16 July 2021 10:12:22 am
Attachments:	image001.png
	image002.png
	image003.png
	image004.png
	image005.png
	Not relevant to your request
	Not relevant to your request

Kia ora,

We note the severe weather warning issued by MetService for the West Coast.

This email is to inform you that LINZ (now called Toitū Te Whenua Land Information New Zealand) is monitoring the situation, and is on standby should you need any assistance with aerial or satellite imagery.

Aerial imagery

Attached is a draft specification for requesting aerial imagery during an emergency.

This may be of assistance if you wish to purchase aerial imagery. It is also the specification LINZ would use if you request our assistance to coordinate the capture, processing and delivery of the aerial imagery on behalf of West Coast CDEM. 0

N

Satellite imagery

We have reviewed the upcoming satellite flyover schedule for Sentinel and Landsat imagery, which is freely available.

In summary, it may be worth looking out for the Sentinel-2B imagery, due to be captured on Sunday 18th July at 10:28am NZT. See extent below.



Note the value of the imagery will depend on cloud cover at the time. Please let us know if you need further assistance from LINZ to view this.

Name	What is P	Useful for	Estimated Capture Time NZ Time	Estimated Capture Time UTC	Accessible for use	Format
Sentinel- 1A	Synthetic Aperture Radar Resolution: 30m	Acquisition of imagery regardless of the weather. <u>https://eos.com/find-</u> <u>satellite/sentinel-1/</u>	Not calculated	Thursday 22 July UTC		Not calculated
Sentinel- 1B	Synthetic Aperture Radar Resolution: 30m	Acquisition of imagery regardless of the weather. <u>https://eos.com/find-</u> <u>satellite/sentinel-1/</u>	Not calculated	Thursday 22 July UTC North West Coast only		Not calculated

Sentinel- 2A	Multispectral Resolution: 10m	Acquisition of imagery for land monitoring. https://eos.com/find- satellite/sentinel-2/	Not calculated	Thursday 22 July UTC		Not calculated
Sentinel- 2B	Multispectral Resolution: 10m	Acquisition of imagery for land monitoring. https://eos.com/find- satellite/sentinel-2/	Sunday 18 July 10:28 NZT Wednesday 21 July NZT	West Coast	1982	Imaging
Landsat- 8		https://eos.com/find- satellite/landsat-8/	Not calculated	None		
Previous clea	ar-sky imagery av	ailable (to use for compari	son)			

Name	Estimated Capture Time NZ Time	Estimated Capture Time UTC
Sentinel-1A	Not calculated	Last covered the West Coast Saturday 10 July UTC
Sentinel-1B	Not calculated	Ast covered the West Coast Thursday 15 July UTC
Sentinel-2A	Not calculated	Last covered part of the West Coast Thursday 15 July UTC More coverage Monday 12 July UTC
Sentinel-2B	Not calculated	Last covered part of the West Coast Saturday 10 July UTC, More coverage Wed 7 July
Landsat-8	•	None

This information was gathered from https://app.spectator.earth/acquisition-plan

To view Sentinel and Landsat imagery, one option is to use Sentinel-hub https://apps.sentinel-hub.com/eobrowser

What are your the next steps?

If you need aerial or satellite imagery, please call the Duty Officer, Susan Shaw or

or direct on

Also please provide us with an Area of Interest in any of these formats:

- 1. Mark up an area on a screenshot
- 2. Provide us access to your data via our AGOL account sshaw_linz
- 3. Add to our LINZ emergency imagery request feature layer or
- 4. Add via our LINZ emergency imagery request webmap

Ngā mihi nui,

Susan

LINZ Duty Officer

Susan Shaw (she/her) Senior Resilience Advisor Resilience Team Location Informa	tion
sshaw@linz.govt.nz Mobile	
2	Wellington Office, Level 7, Radio New Zealand House, 155 The Terrace PO Box 5501, Wellington 6145, New Zealand www.linz.govt.nz data.linz.govt.nz P P P P

This message contains information, which may be in confidence and may be subject to legal privilege. If you are not the intended recipient, you must not peruse, use, disseminate, distribute or copy this message. If you have received this message in error, please notify us immediately (Phone 0800 665 463 or info@linz.govt.nz) and destroy the original message. LINZ accepts no responsibility for changes to this email, or for any attachments, after its transmission from LINZ. Thank You.

Released under the Official Information Act Index t

From:	Charlie Blanch [NEMA]
To:	Simpson, Andrew; Craig Monrad; Duncan, Ian; Callaghan, Paul; Cole, Shane; ^WANGANUI: Anthony
	Edwards; Charlie Blanch [NEMA]; ^WestCoast: Claire Brown; Dan Neely - WREMO
	(dan.neely@wremo.govt.nz); ^DOC: Drew Coleman; Doug Third; ^EXT: Mark Crowe;
	Mike Gillooly [NEMA]; ^CCC:Mike Gillooly;
	<u>^fireandemergency: Nick Pyatt; ^MSD: RonnieGibson;</u> Ross Pringle; <u>^NRC: Shona M;</u> ^TPK: Shaneen
	Simpson-Almond; Allan Grigg; EXT: Andrew Holden;
	^MBIE: Casey Hamiltonharrison; Chris Lind [NEMA]; ^BOPRC: Clinton Naude; ^DOC: Ehebert; ^EXT:Glenn
	Thompson; <u>^MDC: Hamish Waugh</u> ; <u>^CDEM.Canterbury</u> : James Thompson; <u>^NRC</u> : Jenny C;
	Paul
	Bourton; Phil Mackay (emotticer@mackenzie.govt.nz); Sarah Holland INEMAI; ^STJOHN: Lim Chiswell; ^
	fireandemergency: Aaron Waterreus, <u>^CSS</u> ; Brenden Winder, <u>^EXT</u> ; Alma Shaw; <u>^EMBOP</u> ; Andrea
	Thompson, <u>^MBIE</u> : Jason Leppens, <u>^EXT</u> : Jason Hill, <u>^EXT</u> : Kate Hill, <u>^EMBOP</u> : Lee Hazlewood; <u>^EMBOP</u> :
	Lisa Glass; ^EXT: Luci Swatton; ^GNS: N Fournier; ^OTAGOCDEM: Oliver Varley; ^TPK: Panir; ^EXT: Paul
	Manson, <u>^EXT: Richard Hardie</u>
Cc:	Tom Kiel [NEMA];s9(2)(g)(ii) Paige Sims [NEMA]
Subject:	West Coast Severe Weather Event - EMAT Warning Order
Date:	Friday, 16 July 2021 11:44:23 am
Attachments:	image001.jpg
	2021-07-17 West Coast Severe Weather - EMAT Warning Order Appendix C.pdf
	image002.png

IN-CONFIDENCE] Further to the NWS Warning order please update your availability here: Ngā mihi | Many thanks Charlie Charlie Blanch (him/his) | Team Leader, Deployable Capabilities National Emergency Management Agency Te Rākau Whakamakumaru Mobile:

 Charlie Blanch (him/his)
 | Team Leader, Deployable Capabilities

 National Emergency Management Agency Te Rākau Whakamarumaru

 Mobile:
 | www.linkedin.com/in/charles-blanch) | www.civildefence.govt.nz

 Level 7, TSB House, 147 Lambton Quay | PO Box 5010, Wellington 6045, New Zealand

Empowering communities before, during and after emergencies.

Released under the

Appendix C – EMAT Warning Order (Form C)

NEMA will consider EMAT deployment requests against the context of the Emergency. This Warning Order <u>is</u> <u>not</u> a Deployment Order however may precede one and is to provide enhanced situational awareness to deployable EMAT staff.

Ref	Descriptor	Comments				
C1	Time / Date:	16 July 2021.				
		10:30hrs				
C2	To:	EMAT Staff FENZ Operational Support and Logistics Staff NEMA Duty Team				
C3	Issued by:	Charlie Blanch				
C4	Ground	Area of Operations	West Coast			
C5	Event type	Severe Weather Event				
C6	Situation	General	Red Warning in place for Buller and			
	Released	Under the Official	 Westland north of Fox Glacier 36 hours from 8:00pm Thursday to 8:00am Saturday. Forecast: Expect 350 to 400 (increased from 330 to 380mm) of rain about the ranges, and 150 to 200mm about the coast. Peak rates of 20 to 30mm per hour expected during Friday and Saturday, especially in possible thunderstorms. There are also severe weather warnings in place for heavy rain for the West Coast south of Fox Glacier, Nelson, Marlborough and the Canterbury headwaters, as well as strong wind warnings for Taranaki, Marlborough, Wellington, and the Wairarapa. 			
C7	Concept of Operations	Current Phase	The West Coast Group's Emergency Coordination Centre and all West Coast District Emergency Operation Centres (Westland, Grey and Buller) have been activated. The Groups' website has been updated and public messaging is being developed. The issuing of an EMA was discussed last night. Draft text is being prepared for possible use today. NEMA is actively supporting the provision of public messaging as a priority this morning. A Senior REMA (Regional Emergency Management Advisor) is in place in			

			Greymouth to support the West Coast CDEM Group. NEMA is activating the NCC at Mode 2 and has updated its website and social media channels (Facebook and Twitter) to reinforce the warning. The Ashburton EOC has activated in monitoring mode The Canterbury ECC is preparing to activate should it be required.		
		Preliminary Tasks	Not known at this stage		
		Potential Deployment Scope	If requested EMAT would look to deploy to the West Coast within the current weather window. Current availability on AIRNZ Christchurch to Hokitika 17July2021 1625hrs departure, with connecting flights for Auckland based staff. No connecting flights for Wellington based staff today.		
C8	Timings	Expected duration	3-5 days.		
		Notice to Move (NTM)	Please update your availability on the EMAT Cadre Summary link below		
C9	Coordinating	Ensure individual deployme			
	Instructions	Update your availability -			
		Any others			
C10	Local EOC status	Westland – Activated Grey – Activated			
	CO.	Buller - Activated			
C11	Group ECC status	Greymouth - Activated .			
C12	NCC / NCMC status	NEMA NCC at Mode 2			
C13	Deployed NEMA staff		ployed to Greymouth 15Jul2021.		
C14	Anticipated incident		er and communication cuts, isolated		
	development	communities, displaced per	-		
C15	Likelihood of	High			
	deployment	Click or tap here to enter text.			
C16	deployment Additional information/ comments	Click or tap here to enter te	xt.		
		Click or tap here to enter te Update staff availability	ext.		

From:	Sandra James [NEMA]	
То:	Gary Knowles [NEMA];s9(2)(g)(ii)]; NCC.Operations; Roger Ball [NEMA]
Cc:	s9(2)(g)(ii)	-
Subject:	Cancellation of request for NZDF Air Assets	
Date:	Saturday, 17 July 2021 4:37:52 pm	
Attachments:	image001.jpg	

[UNCLASSIFIED]

Kia ora Gary,

As per our conversation can you please cancel the request for NZDF Air Assets to deliver essential groceries to Westport.

Ngā mihi

Sandra

Sandra James | Senior Regional Emergency Management Advisor

National Emergency Management Agency Te Rākau Whakamarumaru Mobile: SatPhone Level 2 CJESP | PO Box 956, Christchurch 8140, New Zealand www.civildefence.govt.nz Empowering communities before, during and after emergencies. Image: SatPhone Image: SatPhone Level 2 CJESP | PO Box 956, Christchurch 8140, New Zealand www.civildefence.govt.nz Empowering communities before, during and after emergencies. Image: SatPhone Image:

From:	<u>^BULLER: BDC PIM</u>			
To:	s9(2)(g)(ii)	; Sandra James [NEMA]		
Subject:	Fw: Emergency Mobile Alert Westport for Approval			
Date:	Saturday, 17 July 2021 7:37	:53 pm		
Attachments:	Emergency Mobile Alert Wes	tport for Approval.docx		

Please circulate to all of Westport township and surrounds.

Released under the Official Information Actu 982

Emergency Mobile Alert Westport for Approval:

CIVIL DEFENCE: Due to rising river levels, people in Westport who haven't yet been evacuated, are advised to SHELTER IN PLACE. If there is risk to life, please call 111. For further information please go to https://www.facebook.com/BullerCD and https://bullerdc.govt.nz

Approved by Don Scott, Local Controller

Released under the Official Information Act, 1982

From:	Sandra James [NEMA]
То:	Roger Ball [NEMA];s9(2)(g)(ii)
Subject:	FW: GREY ECC SITREP 17.07.21 pm
Date:	Saturday, 17 July 2021 4:03:45 pm
Attachments:	SITREP 17.07.21 pm.pdf

[UNCLASSIFIED]

From: WCST-ECC-INTEL s9(2)(g)(ii)

Sent: Saturday, 17 July 2021 3:47 pm

To: Amelia Haskell <amelia.haskell@cdhb.health.nz>; Cecille <Cecille.Lee007@msd.govt.nz>; Clair.McManus005@msd.govt.nz; ^WCRC: Claire Brown <claire.brown@wcrc.govt.nz>; ^EXT: Erica Andrews <erica.andrews@wcrc.govt.nz>; WCST-ECC-INTEL

s9(2)(g)(ii)

>; jamie ruwhiu

jason.macaskill@wcdhb.health.nz; Jennifer Beatson <Jennifer.Beatson007@msd.govt.nz>; Jo Paterson <jo.paterson@wcrc.govt.nz>; Julie Manderson <julie.manderson@education.govt.nz>;

^EXT: Lauren emanuel <lauren.emanuel@wcrc.govt.nz>; WCST-ECC-LOGISTICS

; ^EXT: Matt Beavon <matt.beavon@wcrc.govt.nz>; s9(2)(q)(ii)

Matt.Ewen001@msd.govt.nz; Mike McEnaney <mike.mcenaney@wcrc.govt.nz>; WCST-ECC-; ^EXT: CDEM West Coast Regional OPERATIONS s9(2)(g)(ii)

Council s9(2)(g)(ii)

WCST-ECC-PLANNING

<planning@greyemergencymanagement.nz>; Rachel Forsyth

s9(2)(g)(ii)

<ronnie.gibson002@msd.govt.nz>; Sandra James [NEMA] Sandra.James@nema.govt.nz>;

Simon Chambers [NEMA] <Simon.Chambers@nema.govt.nz>; Taane J

^MSD: RonnieGibson

<TaaneJ@westland.co.nz>; Tearoha Cook <tearoha.cook@westlanddc.govt.nz>; WCST-ECC-

WELFARE s9(2)(g)(ii)

Subject: GREY ECC SITREP 17.07.21 pm

Hi there,

Attached is the Grey ECC SITREP 17.07.21 pm. Kind regards, Sue Aynsley Intel Manager Grey ECC

				WEST GENCY MANAG	COAST	
Incident/Ever	nt Severe Weather	EOC Location	Joint Em Coordina	ergency ation Centre	SITREP Number	3
Date Saturday, 17 July 2021		Tim	e	1	.5.3020:33	
Author Sue Aynsley		Contact [Details	s9(2)(g)(ii)		

EMERGENCY RESPONSE STATUS						
Level 1:	Level 2:	Level 3:	Level 4:	Level 5: Nat		S
Alert	Activation	Local Declaration	Group Declaration	Declaration	_	
		\boxtimes				

EOC CONTACTS				
Radio VHF Ch.	Telephone		Email	Satellite Phone
ESB2	s9(2)(g)(ii)	s9(2)(g	g)(ii)	
Primary method	of		Systems	A
comms:			at Risk:	<u>```</u>

SITUATION OVERVIEW

Cause of emergency, geographic location, main impacts/consequences (succinct statement), escalating/deescalating

Extent or area affected - include map

CODE RED: Severe Weather Warning West Coast Region. Weather situation is escalating Heavy Rain Warning – Friday night-Saturday morning. Worst in Buller region, 130-170mm of rain expected in the ranges from 2.30pmearly Saturday morning. Second swell of weather coming tomorrow Saturday – worst felt in Buller.

Buller.

Declared local state of emergency at 13.15hrs 16th July 2021. Potential 1-100yr event. Heavy rain has been falling since overnight Thursday 15th throughout the region. Escalating as at sitrep 1. Key areas affected currently, road closure at Inangahua (using Brown Ck detour), Granite Ck Karamea washed out road closed, surface flooding near St Canices area. Buller River height 10.2m at Te Kuha at at 13:00hrs (level 1 warning is 7.4m – triggered at 7.30am this morning). Power and utilities functioning as at sitrep1

Update as of 08.30 17/07/2021

WESTPORT

823 people displaced. 630 Homes evacuated. 484 Persons in Evac Centres Remainder in motels or staying with friends and family.

GRANITY.

No abnormal surge reported by local police. Usual amount of debris on road.

LITTLE WANGANUI

River is fast flowing but beginning to fall.

KARAMEA

Some surface flooding but no evacuations required as yet.

PEOPLE ASSESSMENT				
Sector	Displaced	Missing	Fatalities	Injured
Buller	823	0	0	0

DISPLACED Evacuees, e.g. Welfare Accommodation, where, estimated time before re-occupation is possible Note: Table information is appropriate 630 homes evacuated. 823 displaced 484 in Evac Centres Lack of evac centres that will allow pets. South School only one to allow pets is full at 160 evacuees.

PEOPLES CRITICAL NEEDS

Are there any critical needs that should be outlined? Who is dealing with it/is it being dealt with?

Buller: Power generators available. St John on call

Supermarkets contacted – Limited amounts of bread and milk - 2 days' supply

COMMUNITY INFRASTRUCTURE NEEDS

Hospitals and medical centres

Status of these facilities, what impacts or consequences are occurring, are they managing

17-7 Coast Road will not be open tonight.

One from Grey Hospital awaiting air evac.

One to return to Reefton.

Westport Hospital overcrowded with patients sleeping on the floor

Ø

Rest homes

Status of these facilities, what impacts or consequences are occurring, are they managing

17-7 O'Connor Home is updating EOC hourly with conditions and patient welfare reports. No concerns in Grey and Westland

Education Institutions Have schools closed etc

Community Infrastructure Needs

Are there any critical needs that should be outlined? Who is dealing with it/is it being dealt with?

N/A

PROPERTY STATUS
Residential Housing
Numbers and locations of seriously damaged and condemned
Assessments to be carried out when safe to proceed.
Commercial Property
Numbers and locations of seriously damaged and condemned, estimated time of closure
Assessments to be carried out when safe to proceed.
Housing and Property Needs
Are there any critical needs that should be outlined? Who is dealing with it/is it being dealt with?
Buller: 17-7 12:40pm – Team 4 to EOC coms check. Commending tasking of persons removal from
Snodgrass by boat.
Snodgrass by boat.
20
TRANSPORT INFRASTRUCTURE NEEDS
Road Status
Detail the extent of damage, the area affected, response taken, and length of time to reinstate – Local roads and
State Highway
17-7
Current status of West Coast State Highways as follows:
Current status of West Coast State Highways as follows:
Current status of West Coast State Highways as follows:
 SH6 Upper Buller Gorge (Murchison to Inangahua): Closed due to flooding. Update 5pm. – No detour SH6 Inangahua Dip. Closed due to flooding. Update 5pm. Detour via Browns Creek Road. Contractors
 Sho manganda Dip. Closed due to hooding. Opdate Spm. Detour via Browns Creek Road. Contractors continue to assess Browns Creek Road and it is possible that this road will be closed.
 SH6 Lower Buller Gorge: Closed due to slips and flooding at multiple locations. Update 5pm
 SH6 Coast Road: Westport to Rapahoe: Closed due to significant slips at 9 Mile, Meybille Bay. Slip
clearance underway and progressing well. Update 5pm at the latest.
 SH7 Lewis Pass: Closed between Hanmer Turnoff and Springs Junction. Update 5pm (North Canterbury).
Note now open between Waipara and Hanmer Turnoff

SH65: O'Sullivans Bridge to Shennendoah. Closed due to slips and flooding. (Tasman)
SH67 Buller Bridge Closed. Update 6pm
SH67 North of Westport: Road Closed
SH73 Arthurs Pass to Jacksons: Open
SH7 Ikamatua to Stillwater. Open
Note that there is no road access to Westport. Routes off the West Coast are available via Arthurs Pass and the Haast Pass.
Road Status
Detail the extent of damage, the area affected, response taken, and length of time to reinstate – Local roads and
State Highway
NO0
Airport Status
Detail the extent of damage, the area affected, response taken, and length of time to reinstate
17-7 Westport Airport closed until further notice. Civil Aviation advised by Airport Manager
the second se
Generator supply options investigated where needed, 3 generators available from BEL for CDEM
use.
-410
O`
Port Status
Detail the extent of damage, the area affected, response taken, and length of time to reinstate – status of the bar
Buller 17/7 - Coastal Navigation Warning issued by RCCNZ via Harbourmaster at 9.30am. Dredge
close to top of wharf – Harbourmaster will continuously review and advise if further concerns
,5°
Rail Status
Detail the extent of damage, the area affected, response taken, and length of time to reinstate
Buller 17-7 No damage reported as yet. Lights out at Pines
Transport Infrastructure Needs
Are there any critical needs that should be outlined? Who is dealing with it/is it being dealt with?

Lifeline Utility Status
Electricity
Detail the extent of damage, the area affected, response taken, and length of time to reinstate
No reports of issues 17-7 Karamea has lost power and community generator will be operational early afternoon as reported by BEL 11:19am. Power for 8 hours running and attempting to access more fuel but
helicopter unable to fly due to high winds.
3 x generators available from BEL for CDEM use.
Telecommunications
Detail the extent of damage, the area affected, response taken, and length of time to reinstate
Police repeater down.
8
Water Detail the extent of demage the area affected, response taken, and length of time to reinstate
Detail the extent of damage, the area affected, response taken, and length of time to reinstate
a contraction of the second
KO ^{KN}
Waste Water
Detail the extent of damage, the area affected, response taken, and length of time to reinstate
Areas in Westport are experiencing toilet back-ups as the sewer system is full due to stormwater ingress. Residents will be advised that this issue will continue until floodwaters recede and to minimise use of toilets
Power to several pump stations has been isolated by ESL. Consequences of this are sewer
overflows from these pump stations – Roebuck St (by Buller Bridge) and Orowaiti #5 (Cnr Eastons Rd and Domett St). Coms advised to share message regarding potential contamination of
stormwater including residents to be advised to stay out of all floodwaters
17-7 Possible rupture to sewer main (or water main) opposite 28 Pakington Street – waiting for
update Q
Westport residents have been advised to conserve water and not to use dishwashers etc until further notice. Also to minimise flushing of toilets and taking showers.
Petroleum
Detail the extent of damage, the area affected, response taken, and length of time to reinstate
With increase of flood water there is a possibility that BP Westport will be inundated. This will become an environmental issue.
Lifeline Utility Needs
Are there any critical needs that should be outlined? Who is dealing with it/is it being dealt with?

Buller EOC has notified ECC that Westport is running low on staples such as bread and milk.

A NH90 has been requested from the Defence Force to assist with distribution. Bad weather means this will not fly in until Sunday morning

Released under the Official Information Act 1982

Environmental Status
Waste and pollution
Debris, garbage and spills, issues with large scale removal and processing of
17-7. 9.30 Buller - Debris and potential contaminated items being washed down Buller River -
Coastal Navigation warning issued at 09:30hrs
Formation a community and a minutesian
Farming community and agriculture
Extent of impact on the farming community and response taken
17-7 Buller - Usual precautions being taken
Pet needs – SPCA has room for cats, 6 dogs can be housed at the pound.
– MPI on route to Buller (not sure how) – assuming regarding stock losses
Environmental Needs
Environmental Needs Are there any critical needs that should be outlined? Who is dealing with it/is it being dealt with?
- Å
\$O*
All's
O^*
$\mathcal{O}_{\mathcal{O}_{\mathcal{O}}}$
Q
Released under the
\sim
NO C
00
Y

Recovery Status

Summary

List any activity that has occurred or needs to occur. Has a Local Recovery Manager been appointed?

Planning

Plans

Summary of Response Coordination Plan (briefing times, deadlines, key EOC activities

Buller EOC has requested evacuees stay at Centres until a better idea of the effects of flooding and hey can then brief the residents.

Police reports some residents have returned home and may prompt a second round of evacuations by emergency services

Potential Issues

Factors that may affect the response/recovery positively or negatively

17-7 Insufficient capacity at Welfare Centres. Phelan Hall is available to be activated if needed.

Hazards and Warnings

Include information on the hazard, such as the latest MetService warnings/information etc

Severe Weather Warnings & Watches

Issued at 9:51am Saturday 17 Jul 2021

RED WARNING for heavy rain remains for Buller. Heavy rain and northerly gales for many parts of central and northern New Zealand

An active front over the Tasman Sea moves slowly eastwards across central and northern New Zealand today, followed by a broad trough on Sunday. This front has brought heavy rain to many parts of central New Zealand and is expected to bring further heavy rain and northerly gales to central and northern areas.

A RED WARNING remains in force for heavy rain in Buller. Further flooding is quite likely in some areas, as are slips and disruption to transport, and power outages. Some communities could become isolated. Also, severe northerly gales about parts of central New Zealand could damage trees, powerlines and unsecured structures, and make driving hazardous.

People are advised to stay up to date with the latest forecasts in case any changes are made, or further areas are added.

Heavy Rain Warning

This rain is expected to cause dangerous river conditions and significant flooding. Slips and floodwaters are likely to disrupt travel, making some roads impassable and possibly isolating communities.

Area: Buller

Valid: 18 hours from 9:00am Saturday to 3:00am Sunday

Forecast: Expect a further 70 to 120mm of rain about the ranges on top of what has already fallen, with 40 to 70mm near the coast. Peak intensities of 15 to 25mm/h about the ranges this morning, then 10 to 15mm/h from this afternoon.

Heavy Rain Warning

Heavy rain may cause streams and rivers to rise rapidly. Surface flooding and slips are also possible and driving conditions may be hazardous.

Anticipated Situation Development How is the event anticipated to evolve

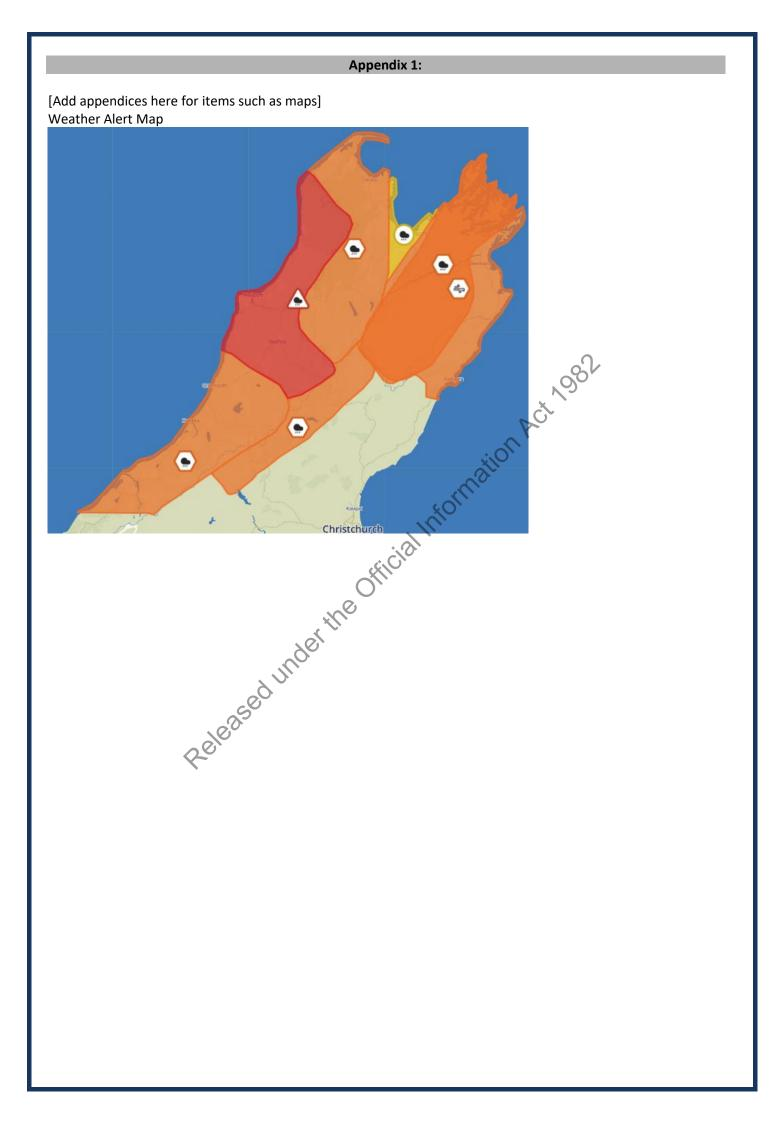
17-7 Heaviest rain in Buller from between 10.00 and 14.00 with a prediction of 70-100mm. Chance of falls up to 130mm in some areas. People not in Westport's compulsory evacuation zones should be prepared to evacuate at any time over the next 12-24hrs

Priority Actions

List the key priorities for the management of the response over the next 24 hours or period as set by the Local/Group Controller

Refer to Buller EOC

	The next SITREF	will be issued	at	
Date	Sunday, 18 July 2021	Time		3.30
Controller Name	John Canning	Signature	Man 1	



From:	WCST-ECC-CONTROLLER
To:	s9(2)(g)(ii) →(2)(g)(ii)
Subject:	FW: sit rep
Date:	Saturday, 17 July 2021 6:08:06 am
Attachments:	Outlook-10mc22ot.jpg
	SITREP 16-07-21 #4 Buller.docx

From: WCST-ECC-INTEL s9(2)(g)(ii)
Sent: Saturday, 17 July 2021 4:58 AM To: WCST-ECC-OPERATIONS s9(2)(g)(ii) ; WCST-ECC-LOGISTICS
s9(2)(g)(ii) ; WCST-ECC-PLANNING s9(2)(g)(ii) ; WCST-ECC-CONTROLLER s9(2)(g)(ii) ; Subject: FW: sit rep ;
From: bdc.intel <mark>s9(2)(g)(ii)</mark> Sent: Saturday, 17 July 2021 4:56 AM
To: WCST-ECC-INTEL s9(2)(g)(ii)
Subject: sit rep
Sent: Saturday, 17 July 2021 4:56 AM To: WCST-ECC-INTEL S9(2)(g)(ii) Subject: sit rep Intel/Planning Manager Email S9(2)(g)(ii) Buller Emergency Operations Centre Phone 03 789 7999 Intelligence Function: Planning Function: Email Disclaimer: This correspondence is for the named person's use Only. It may contain confidential or legally privileged
Buller Emergency Operations Centre Phone 03 789 7999
Intelligence Function:
Planning Function:
information or both. No confidentiality or privilege is waived or lost by any mistransmission. If you receive this correspondence in error, please immediately delete it from your system and notified the sender. You must not disclose, copy or relay any part of this
correspondence if you are not the intended recipient. Any (it)'s expressed in this message are those of the individual sender, except where the sender expressly, and with authority, states them to be the views of Buller Civil Defence
Ψ

SITUATION REPORT



Completed by Intel

Incident/Event	Severe weather event red alert	EOC Location	Buller D	istrict EOC	SITREP Number	4
Date	Saturday, 17 July 2021	Tim	le		04:00hrs	
Author	Intel Buller	Con	tact Deta	ils		

		EMERGENCY RESPONSE	STATUS	
Level 1: Alert	Level 2: Activation	Level 3: Local Declaration ⊠	Level 4: Group Declaration	Level 5: Nat Declaration

		EOC CONTACTS		
Radio VHF Ch.	Telephone	Email	Satelli	te Phone
ESB2			1900	
Primary method of comms:	d	Systems at Risk:	ACC'	

SITUATION OVERVIEW

Cause of emergency, geographic location, main impacts/consequences (succinct statement), escalating/deescalating

Extent or area affected – include map

Declared local state of emergency at 13:15hrs 16th July 2021. Potential 1-100yr event. Heavy rain has been falling since overnight Thursday 15th throughout the region. Escalating further since sitrep 1 with compulsory evacuations commenced in Westport at 1800hrs. Key areas affected currently, road closure at Inangahua (using Brown Ck detour), Granite Ck Karamea washed out road closed, surface flooding, slip closed Coast Rd 6.30pm and SH7 at Reefton 5.40pm also closed with a detour available to Greymouth. Buller Gorge closed by NZTA @2130. Buller River height 10.2m at Te Kuha as at 13:00hrs (level 1 warning is 7.4m – triggered at 7.30am this morning). River height at 0300hrs was 11.319m and flow 7115 cum/s(triggered level 2 of 11m at 0130). Power and utilities functioning as per sitrep1.

Mohikinui at 6.5m. Evacuation as needed at Seddonville. Currently holding @0215.

Karamea at 5.3m

0	0			
N N	PEC	OPLE ASSESSMENT		
Sector	Displaced	Missing	Fatalities	Injured
	0	0	0	0

DISPLACED

Evacuees, e.g. Welfare Accommodation, where, estimated time before re-occupation is possible Note: Table information is appropriate

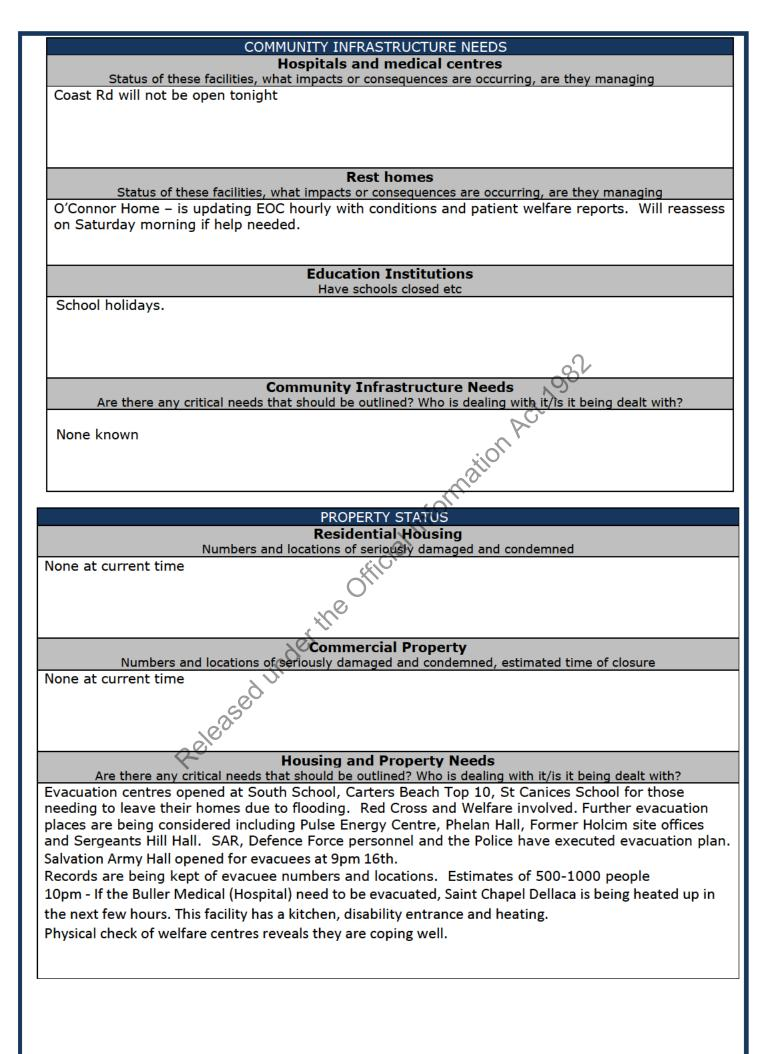
Evacuation areas include: see attached maps Capacity is South school 160, salvation army 100,st canices 110, Westport field station opening to take overflow

PEOPLES CRITICAL NEEDS

Are there any critical needs that should be outlined? Who is dealing with it/is it being dealt with?

Several calls from emergency services regarding critical needs and relocation of people at this sitrep. Welfare available for calls. Power generators available, St Johns on call

Released under the Official Information Act 1982



TRANSPORT INFRASTRUCTURE NEEDS
Road Status
Detail the extent of damage, the area affected, response taken, and length of time to reinstate – Local roads and State Highway
No Closed Road in Greater Westport area.
Detour at Browns Creek in use at Inangahua.
Granite Creek road closed Little Wanganui
Buller Gorge – minor slips and surface flow reported. Closed by NZTA at 2130
SH6 Coast Rd closed – confirmed at 18:30hrs (slips). SH7 closed at Stillwater 17:40hrs detour
through Taylorville Flooding at Stephens Rd reported 20:00hrs – signage is in place
Regular inspections occurring. Westreef keeping us informed of developments
Road to Carters beach has surface flooding. Signs are out.recommended to avoid.
Maimai valley road bridge out - Minimal impact to network
Punakaiki reported in at 20:44hrs - Rivers still ok. Radio contact made with Westport and
Greymouth today. Two road closures at Meybille Bay and Nine Mile mean they're isolated. The co-
ordinators will do another check in the morning.
Water on state highway just past Orowaiti bridge. One lane open
Airport Status
Detail the extent of damage, the area affected, response taken, and length of time to reinstate No damage – to check in morning regarding potential for inundation or debris from surges
No damage – to check in morning regarding potential for mundation of debris from surges
Port Status
Detail the extent of damage, the area affected, response taken and length of time to reinstate – status of the
bar
No damage
10.30 16/7 harbourmaster reports tide guage at lagoon 4.5m, water over yacht club car park.
Dredge secured.
Solution of the second s
Rail Status
Detail the extent of damage, the area affected, response taken, and length of time to reinstate
No damage reported as yet
No damage reported as yet
Transport Infrastructure Needs
Are there any critical needs that should be outlined? Who is dealing with it/is it being dealt with?
N/A

Lifeline Utility Status Electricity Detail the extent of damage, the area affected, response taken, and length of time to reinstate Normal operation Generator supply options investigated where needed, 3 x generators available from BEL for CDEM use. Pump available from Nelson 300m3/hr if needed. Telecommunications Detail the extent of damage, the area affected, response taken, and length of time to reinstate Sand bags being installed at the Westport exchange building. No other issues reported Water Detail the extent of damage, the area affected, response taken, and length of time to reinstate Functioning Waste Water Detail the extent of damage, the area affected, response taken, and length of time to reinstate Areas in Westport are experiencing toilet back-ups as the sewer system is full due to stormwater ingress. Residents will be advised that this issue will continue until floodwaters recede and to minimise use of toilets. North side of Domett St, reported sewer issues at 20:30pm with raw sewage coming into people's houses through their toilets...not verified. WestReef, welfare & PIM advised to communicate that evacuation may be necessary if this is occurring and to contact Westreef immediately. Power to several pump stations has been isolated by ESL. Consequences of this are sewer overflows from these pump stations - Roebuck St (by Buller Bridge) and Orowaiti #5 (Cnr Eastons Rd and Domett St). Coms advised to share message regarding potential contamination of stormwater including residents to be advised to stay out of all floodwaters. Petroleum Detail the extent of damage, the area affected, response taken, and length of time to reinstate Normal operation **Lifeline Utility Needs** Are there any critical needs that should be outlined? Who is dealing with it/is it being dealt with?

Environmental Status
Waste and pollution Debris, garbage and spills, issues with large scale removal and processing of
N/A
Farming community and agriculture
Extent of impact on the farming community and response taken Usual precautions being taken
Pet needs – SPCA has room for cats, 6 dogs can be housed at the pound. Reports of stock in
danger at Whitecliffs with animal control recommendation that they be left as it is too dangerous to try to get them out.
to try to get them out.
Environmental Needs Are there any critical needs that should be outlined? Who is dealing with it/is it being dealt with?
N/A
Č.
Environmental Needs Are there any critical needs that should be outlined? Who is dealing with it/is it being dealt with? N/A N/A N/A N/A N/A N/A
40 ¹
ALL
- He
Released under the
1 NO
SOC SOC
NC O
\mathcal{Q}^{\otimes}

Recovery Status

Summary

List any activity that has occurred or needs to occur. Has a Local Recovery Manager been appointed?

Planning

Plans

Summary of Response Coordination Plan (briefing times, deadlines, key EOC activities

Evacuations completed and welfare centres opened as required as required provided with any assistance needed.

Concern over effects of tide and sea conditions with next high tide 3.1m at 03:40hrs 17th 3x EMAT staff arrived at 0030 to assist planning

Potential Issues Factors that may affect the response/recovery positively or negatively

Further areas needing evacuation. Residents that resist evacuation. Insufficient capacity at Welfare Centres

Hazards and Warnings

Include information on the hazard, such as the latest MetService warnings/information etc

 MetService issued a Red Warning for Heavy Rain for Buller and Westland north of Fox Glacier regions. Heavy Rain Warning

For Buller and Westland from Otira northwards, expect a further 150 to 200mm of rain about the ranges on top of what has already fallen, with 70 to 100mm near the coast. Peak intensities of 20 to 30mm/h and possible thunderstorms. This brings expected rainfall totals for the event here to 350 to 400mm in some places, and up to 500mm about higher peaks. This area of rain continues into early Saturday evening. For Westland north of Fox Glacier and south of Otira, expect a further 90 to 130mm of rain about the ranges on top of what has already fallen, with 50 to 70mm near the coast. Peak intensities of 20 to 30mm/h and possible thunderstorms. This brings expected rainfall totals for the event here to 300 to 30mm/h and possible thunderstorms. This brings expected rainfall totals for the event here to 300 to 30mm/h and possible thunderstorms. This brings expected rainfall totals for the event here to 300 to 400mm in some places, and up to 500mm about higher peaks. This area of rain should ease tate Saturday morning.

This rain is expected to cause dangerous river conditions and significant flooding. Slips and floodwaters are likely to disrupt travel, making some roads impassable and possibly isolating communities.

Issued at: 8:58pm Fri 16 Jul

Next update: 10:00am Sat 17 Jul

0

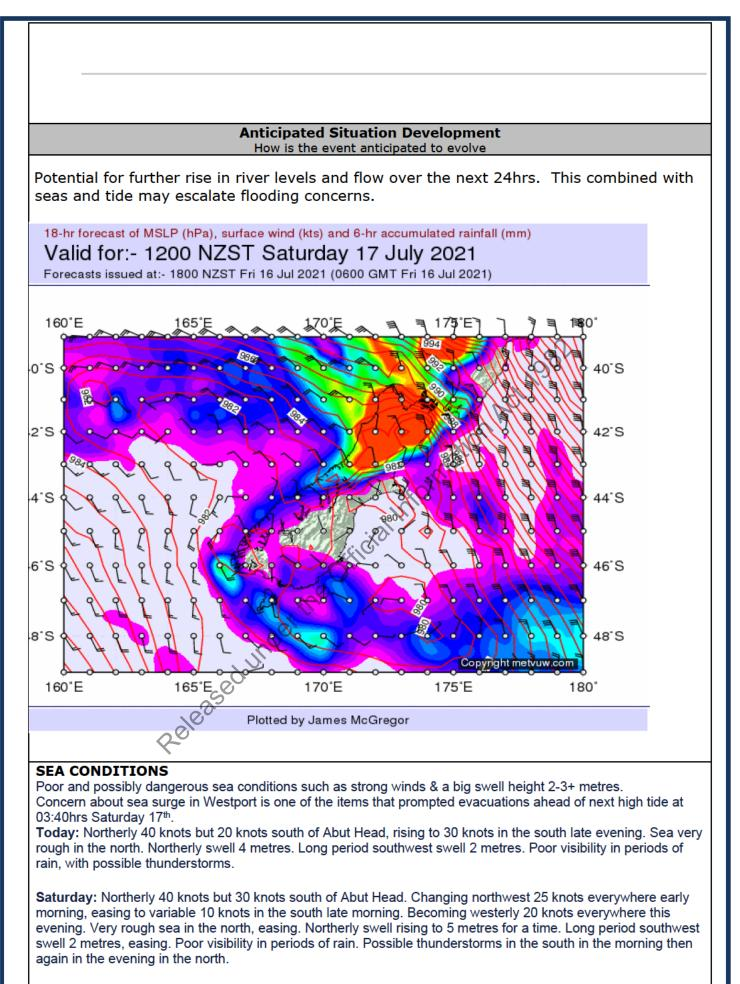
Strong north to northwest winds are forecast to be severe at times, with gusts of 120 km/h in exposed places. Further northwest gales possible in exposed places of Nelson through Saturday.

Strong wind gusts could damage trees, powerlines and unsecured structures. Driving may be hazardous, especially for high-sided vehicles and motorcycles.

Issued at: 8:58pm Fri 16 Jul

Next update: 10:00am Sat 17 Jul

Other Rivers, Mokihinui 6.5 04:00hrs 17th , Karamea 5.3m



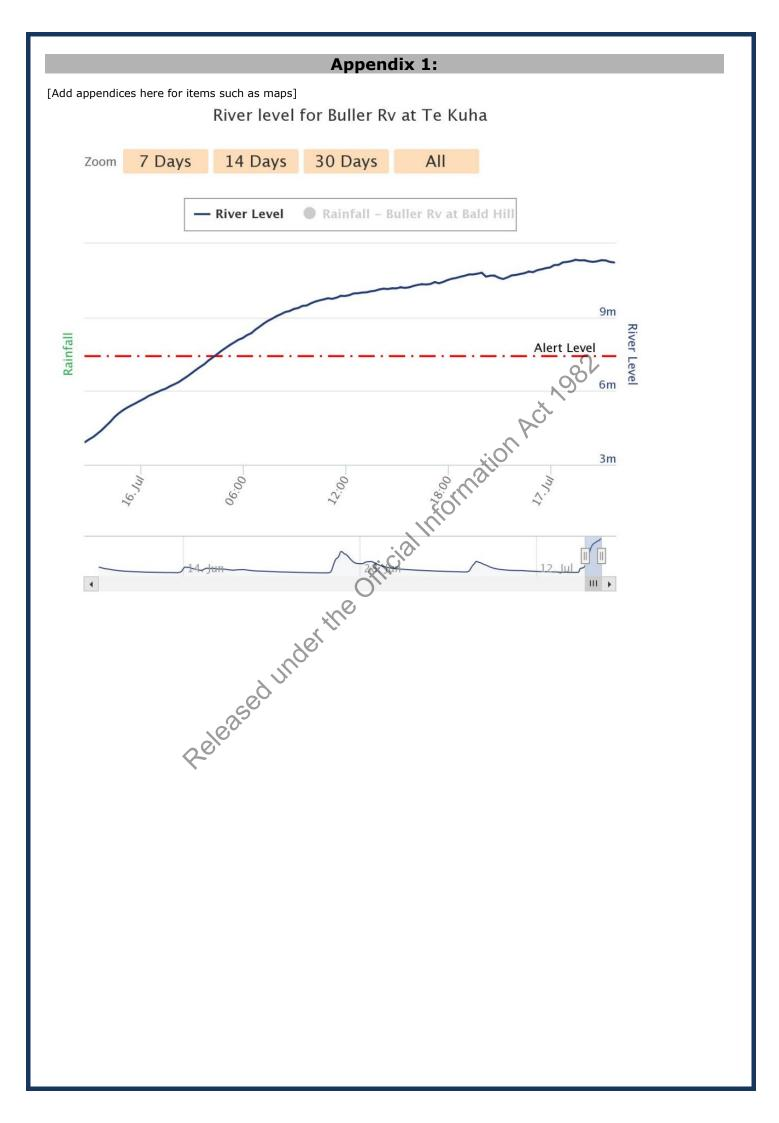
Sunday: Southwest 15 knots, easing to variable 10 knots for a time in the morning. Moderate northwest swell.

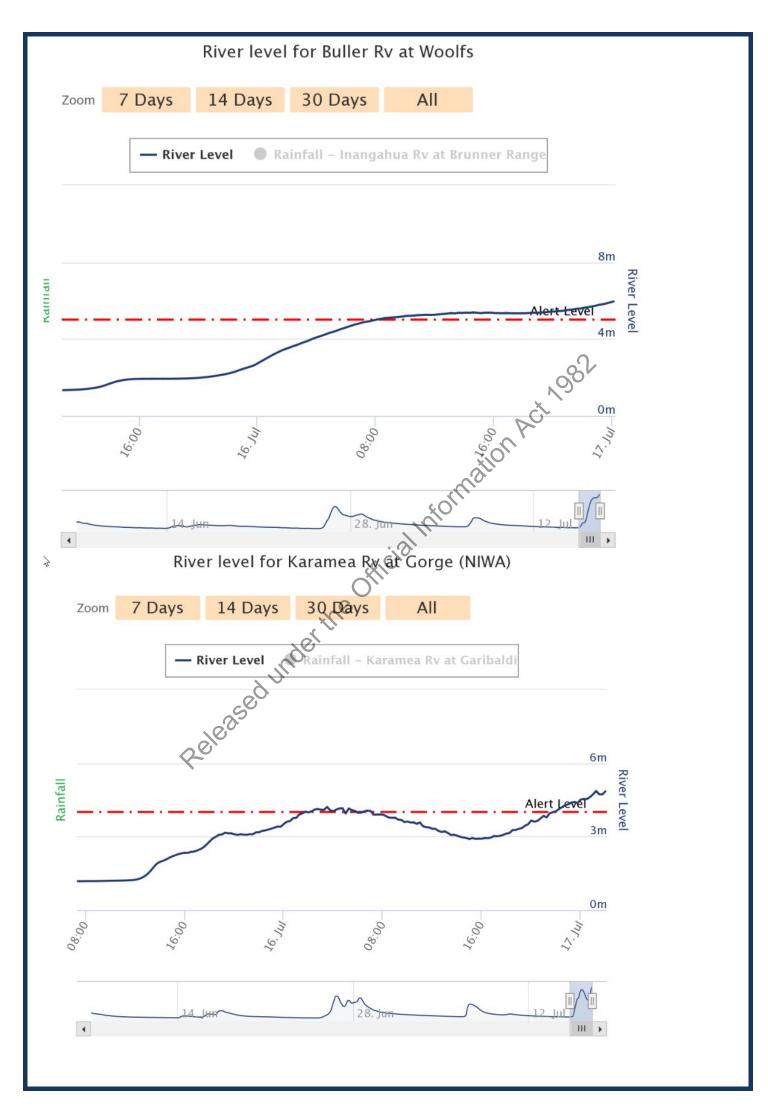
Priority Actions

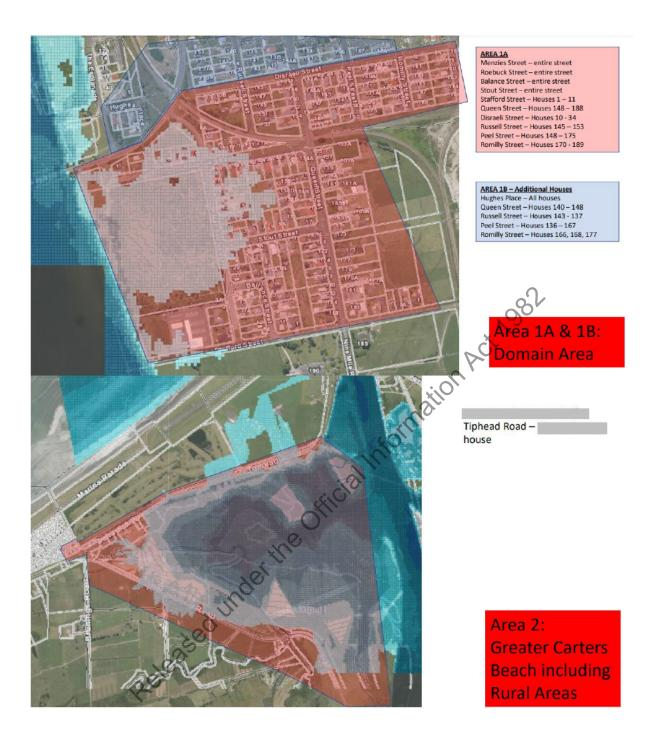
List the key priorities for the management of the response over the next 24 hours or period as set by the Local/Group Controller

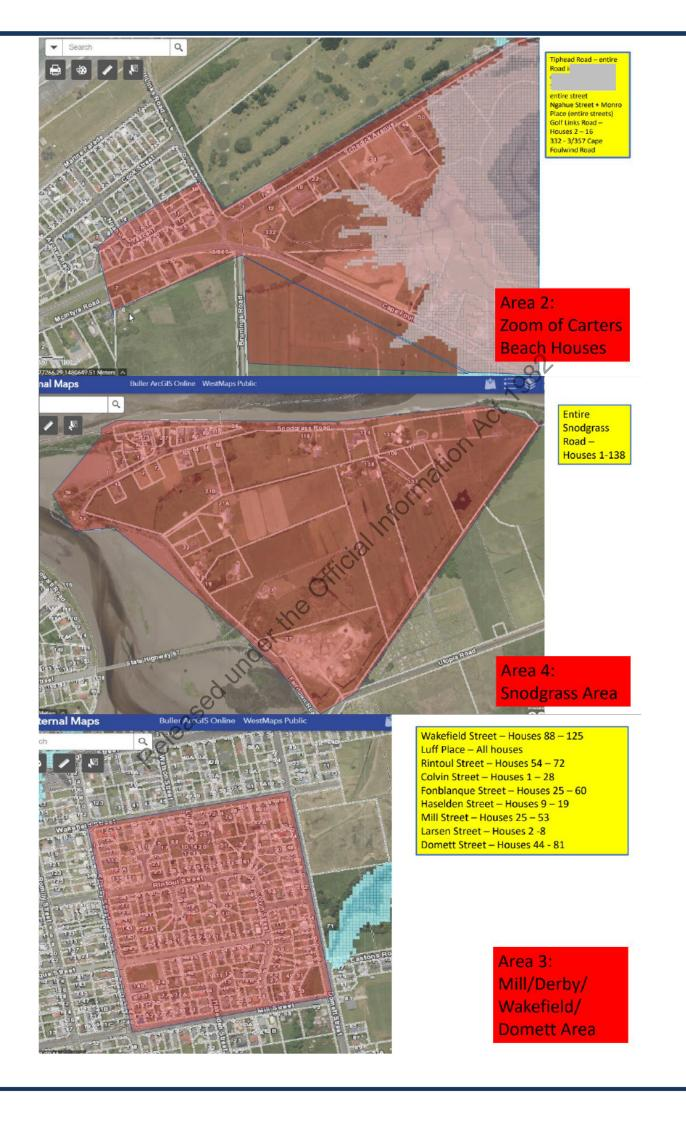
Continue Evacuations and assess need for further evacuations Monitoring of River Levels and Flow Assessment of flood prone sites Repeat as above

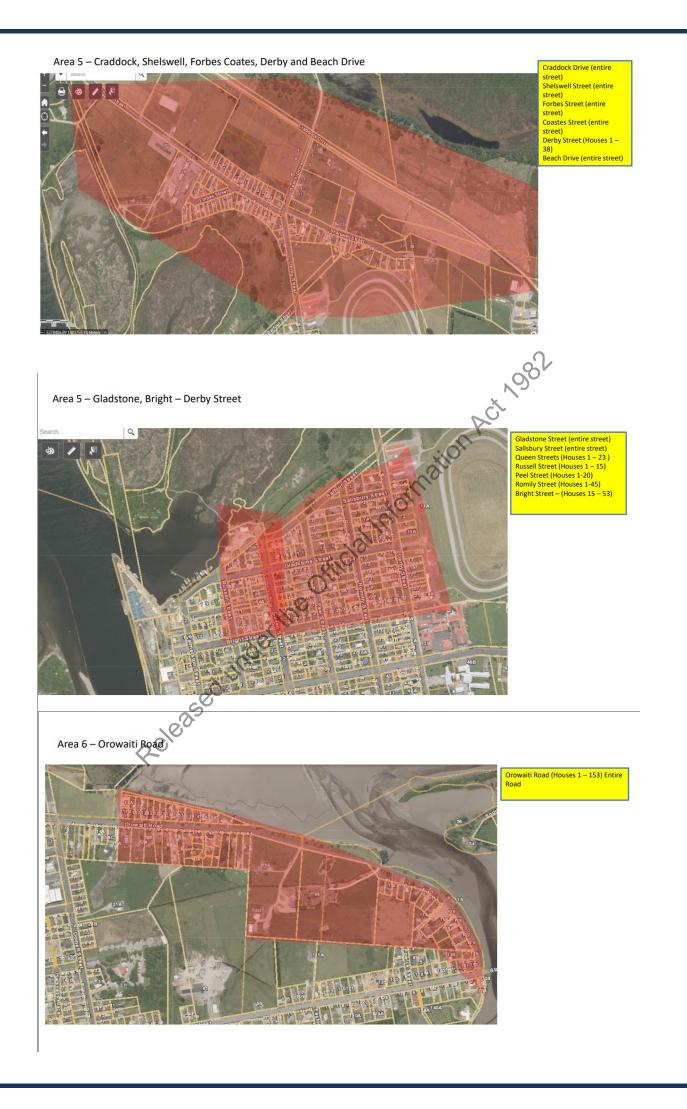
	The next SITREP w	vill be issu	ed at	
Date Satur	day, 17 July 2021	Time	001	7:00hrs
Controller Name		Signature	N. S.	
Release	dunder the	Jal Inform	ed at 982 Act 1982 Ration Act	











Area 7 - Kawatiri Place and lower Eastons Road



From: To: Subject: Date: Attachments:	Jo. Guard (NEMA)
EMA has now Ngā mihi	been sent.
Jo Guard Duty	/ Manager
	Im Leader Exercises, Evaluation, and Lessons Management gency Management Agency Te Rākau Whakamarumaru Mobile: www.civildefence.govt.nz Level 7, TSB House, 147 Lambton Quay PO Box 5010, Wellington 6045, New Zealand
Empowering	communities before, during and after emergencies.
	n <bdc.pim@bdc.govt.nz> y, 17 July 2021 8:30 pm</bdc.pim@bdc.govt.nz>
	NEMA] <jo.guard@nema.govt.nz>; s9(2)(g)(ii) <pre>Sandra James [NEMA]</pre> <pre>s@nema.govt.nz>; ^WCRC: Claire Brown <claire.brown@wcrc.govt.nz></claire.brown@wcrc.govt.nz></pre></jo.guard@nema.govt.nz>
Subject: Re: E	Inessage
HI JO YES it is the r	nessage
thanks	Č.
To: bdc.pim < Claire Brown Subject: RE: E [UNCLASSIFIE Hi there Just confirmir	×O [×]
	ig that this is the message you wish to send as there was no attachment to this email. add FROM WEST COAST CIVILDEFENCE for clarity. Offician Offician (Manager, eleaa
Ngā mihi	- A S
Jo Guard Duty Jo Guard Tea National Emer Direct Dial:	/ Manager Im Leader Bertises, Evaluation, and Lessons Management gency Management Agency Te Rākau Whakamarumaru Mobile: www.civilidefence.govt.nz Level 7, TSB House, 147 Lambton Quay PO Box 5010, Wellington 6045, New Zealand
Empowering o	communities before, during and after emergencies.
	n < <u>bdc.pim@bdc.govt.nz</u> >
To: s9(2)(g) < <u>claire.brown</u>	y, 17 July 2021 8:15 pm (ii)] S9(2)(g)(ii) Sandra James [NEMA] < <u>Sandra James@nema.govt.nz</u> >; ^WCRC: Claire Brown @wcrc.govt.nz> imergency Mobile Alert Westport for Approval
As requested	I the Group Controller for West Coast ECC, John Canning, has given verbal approval for the EMA attached through a controller's all 2000 this evening.
	n < <u>bdc.pim@bdc.govt.nz</u> > y, July 17, 2021 7:37 PM <u>sandra.iames@nema.govt.nz</u> < <u>sandra.iames@nema.govt.nz</u> >
	Emergency Mobile Alert Westport for Approval

Please circulate to all of Westport township and surrounds.

The information contained in this email message is for the attention of the intended recipient only and is not necessarily the official view or communication of the Department of the Prime Minister and Cabinet. If you are not the intended recipient you must not disclose, copy or distribute this message or the information in it. If you have received this message in error, please destroy the email and notify the sender immediately.

Released under the Official Information Act 1982